

OSHKOSH 2023 NOTICE





| Preflight Planning | 1-4 |
|------------------------------|-------|
| VFR Arrival | 5-14 |
| IFR/VFR Departure | 15-16 |
| Oshkosh Airport Notes | 17 |
| Turbine/Warbird Arrival | 18 |
| Seaplane Base | 19 |
| Helicopter Arrival/Departure | 20 |
| Ultralight Arrival/Departure | 21 |
| Fond du Lac | 22-23 |
| Appleton | 24-25 |
| IFR Arrival/Departure | 26-29 |
| Flight Service Info | 30 |
| | |

Changes for 2023

- o Fond du Lac Diversion Procedure removed
- o Ultralight Pattern changed
- 0
- 0

This notice does not supersede restrictions contained in other FDC

NOTAMs.

Preflight Planning

For one week each year, EAA AirVenture Oshkosh has the highest concentration of aircraft in the world. Your careful reading and adherence to the procedures in this Notice are essential to maintaining the safety record of this event. Flight planning should include thorough familiarity with Notice procedures, as well as knowledge of primary and alternate airports. Keep a copy of this Notice available for in-flight reference.

Planning your Alternate Airport

- Pilots intending to land at Wittman Regional Airport (OSH) should be prepared for the possibility of diverting to an alternate airport, such as Fond du Lac (FLD), Appleton (ATW), or Green Bay (GRB). These airports have parking and scheduled transportation to Oshkosh.
- If your alternate is Fond du Lac, check pages 22-23 for temporary control tower information.
- Pilots on VFR flight plans diverting from Oshkosh are reminded to change their flight plan destination with flight service.

OSH Flight Planning

Beginning Thursday, July 20, 2023, OSH is closed to all arriving aircraft from 8:00 PM until 7:00 AM CDT daily. Also, some or all categories of aircraft may not be accepted due to parking saturation, ground conditions, TFRs, scheduled airshows, or other activities.

OSH Airshow Demonstration Area/TFRs

The Airshow Demonstration Area and Temporary Flight Restrictions (TFRs) are within a 5 NM radius of Wittman Regional Airport from the surface to 16,000' MSL. TFR information will be posted at <u>tfr.faa.gov</u>.

2023 Oshkosh Airshow/TFR Times (CDT)

Monday, July 24, thru Saturday, July 29: 2:15-6:30PM NIGHT SHOW Wednesday, July 26: 8:00-10:00 PM NIGHT SHOW Saturday, July 29: 8:00-10:00 PM Sunday, July 30: 1:00-4:30 PM

Wittman Regional Airport will be closed via Class D NOTAMs and all aircraft must remain clear of the Airshow Demonstration Area and the TFRs when they are active.

Check the Arrival ATIS (125.9) to determine when the airport is reopened. OSH arrivals are normally resumed 30 minutes after each afternoon airshow.

OSH Aircraft Parking

- Separate aircraft parking areas are used at OSH for different types of aircraft. Parking for show planes (experimental, warbird, rotorcraft, amphibian, and production aircraft manufactured prior to 1971) has generally been available throughout EAA AirVenture. Parking and camping areas for other aircraft may reach saturation at times.
- Parking area status is available via_ www.eaa.org/aircraftparking. The AirVenture Arrival ATIS (125.9) also has parking availability information, when applicable.
- Some aircraft camping and parking areas have changed for 2023 to maximize use of available space. Pilots need to follow ground marshal signals to the locations currently in use.
- Pilots landing at OSH must use a printed sign to designate their intended parking or camping area. The sign should have large dark letters readable from at least fifty feet. It can be handmade or printed from www.eaa.org/signs (no tablet computer signs, please). Display it in the left side of your windshield after landing. Use one of the following codes:

Homebuilt Homebuilt HBC **HBP** Parking Camping Vintage Vintage VAC Aircraft Aircraft Camping Parking General General Aviation Aviation GAC GAP Parking Camping

Warbird Area WB

Aerobatic

Club

Basler Ramp (with prior permission)

Seaplane

Area

(amphibian)

FB0

 Optional: GAP and GAC may place an additional sign with N or S to request North 40 or South 40.
 THESE REQUESTS ARE NOT GUARANTEED.

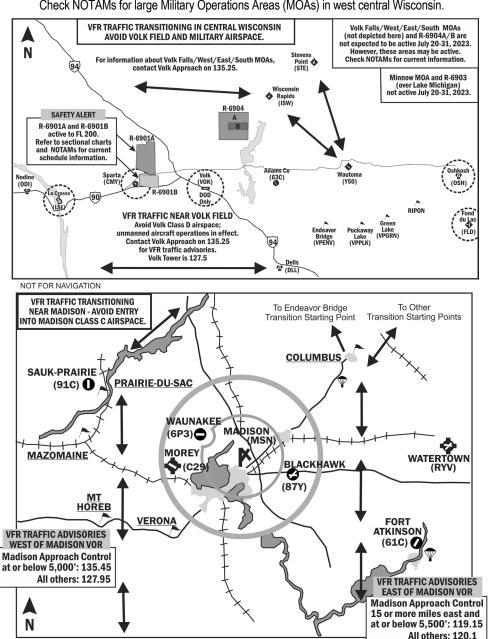
IAC

- A similar sign with the letters VFR or IFR will be used when you depart.
- Text OSHARRIVAL to 64600 for updates on the current status of AirVenture arrivals.

VFR Route Planning Guide

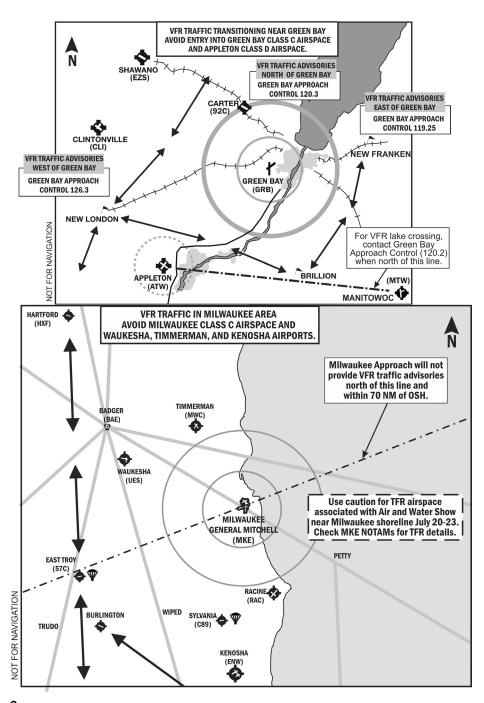
The VFR arrival to Oshkosh starts at the ATC designated Transition to the City of Ripon, Wisconsin (Chicago sectional chart). These four graphics show sample routes that bypass highdensity airports en route to and leaving the AirVenture area. Be sure to use current charts. Use extra caution for heavy traffic.

Check NOTAMs for large Military Operations Areas (MOAs) in west central Wisconsin.

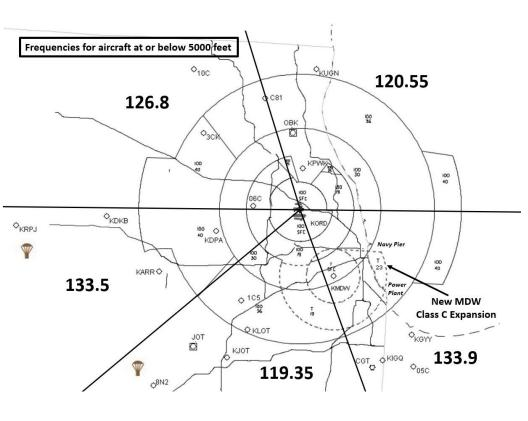


NOT FOR NAVIGATION

VFR Route Planning Guide



VFR Transition through Chicago Approach



- Pilots are urged to use the VFR FLYWAY PLANNING CHART for the Chicago area.
- Class Bravo clearances for VFR aircraft not available.
- VFR services at or above 5,500: North of ORD: 125.0 South of ORD: 126.62
- ORD arrivals enter Chicago airspace between 9,000 and 12,000 feet. VFR overflights strongly encouraged to receive flight following.
- Aircraft transiting the shoreline MDW ATIS 132.75. If MDW landing 22L jet traffic crosses shoreline at 3000 feet. Pilots urged to remain below MDW Class C airspace.
- The floor of the west side Class Bravo is 4,000 feet. Use caution for jet traffic level at 4,000 feet.
- Caution heavy parachute activity near 8N2 and RPJ at or below 14,500'MSL

General Information

This procedure is to be used by all VFR aircraft landing at OSH from Thursday, July 20 at Noon CDT through Noon Monday, July 31, 2023 (except those using the Turbine/Warbird, Ultralight or NORDO arrivals).

The procedure starts by using one of the ATC designated Transitions to Ripon, WI (15NM SW of OSH), requires visual navigation, and can be supplemented by VFR Waypoints. Pilots then follow a railroad track from Ripon to Fisk, WI. ATC at Fisk controls traffic flow and assigns OSH landing runways and approach paths (pages 10 - 13).

Planning

Plan your arrival to avoid airport closure periods, such as the daily airshows listed on page 1. Arrivals normally resume 30 minutes after daytime airshows. Allow ample time to arrive and park before the daily airport closure at 8 PM CDT.

Plan your fuel load carefully. If you do not have sufficient fuel for unexpected holding and possible landing goarounds, divert to an alternate. If your fuel status is critical, notify ATC immediately.

First, fly the aircraft. If you are not comfortable with the OSH AirVenture procedures, please consider flying into FLD or ATW and taking public transportation to OSH.

Approaching Transition Starting Point

Ensure lights are on within 50 miles of OSH. Leave transponder on throughout approach.

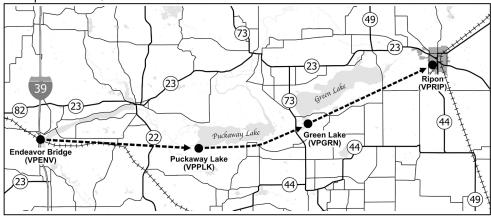
Tune to Arrival ATIS (125.9) no later than 60 miles from OSH Airport and note arrival runways in use. Have Notice arrival pages mentioned on ATIS available. Then monitor Fisk Approach (120.7).

Arrive at Transition Starting Point at 90 knots and 1,800'. For aircraft unable to operate comfortably at 90 knots:

- Slower aircraft should use maximum cruising speed. ATC recommends arrival at Fisk 7:00-7:30 AM CDT if practicable.
- Faster aircraft use 135 knots and 2,300'if needed for safety of flight.

Transitions

Begin the procedure at the ATC designated Transition starting point. ATC will advertise the transition starting point on the Arrival ATIS; however real time changes may be made on FISK Approach Frequency. Pick out an aircraft of similar type and speed to follow. Remain at least ½ mile in-trail behind the aircraft you are following. Do not fly side by side unless you are a flight. Do not overtake another aircraft. Do not "S-turn" to follow another aircraft, instead break off the procedure and proceed to the starting point and follow another aircraft of similar speed.



Not for Navigation

Endeavor Bridge Transition

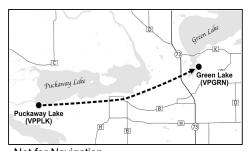
This Transition starts at the city of Endeavor, WI (47 miles SW of OSH) and is used during **extremely high volumes of traffic.** This transition has a VFR Waypoint (VPENV= 434503N/892856W) and is located over the junction of Interstate 39 and railroad tracks north of the city. Proceed from this point to the SW corner of Puckaway Lake, then the SW corner of Green Lake, then Ripon, then Fisk via the railroad tracks. There are few visual reference points on this transition between Endeavor and Puckaway Lake. A 095° track for 11 miles is a good reference.



Not for Navigation

Puckaway Lake Transition

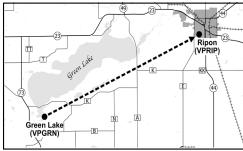
This Transition starts at the SW corner of Puckaway Lake, WI (36 miles SW of OSH) and has a VFR Waypoint (VPPLK= 434425N/891329W). Proceed from this point to the SW corner of Green Lake keeping the shoreline of Puckaway Lake off your left, then to Ripon, then to Fisk via the railroad tracks. Maintaining appropriate in-trail spacing will improve the likelihood of continuing inbound on the procedure later.



Not for Navigation

Green Lake Transition

This Transition starts at the SW corner of Green Lake, WI (26 NM SW of OSH). This Transition has a VFR Waypoint (VPGRN = 434608N/890250W). Proceed single file from the SW corner of Green Lake to the city of Ripon (RIPON= 435017N/885040W) then Fisk, WI via the railroad tracks. Remain ½ mile intrail of the aircraft you are following.



Not for Navigation

Ripon to Fisk

If holding is not in progress, proceed to the northeast corner of Ripon (OSH 232°, 15.5 DME).

Proceed single file, directly over the railroad tracks from Ripon northeast to Fisk (10 miles). Remain at least ½ mile in-trail behind any aircraft you are following. Do not overtake another aircraft unless authorized by ATC.

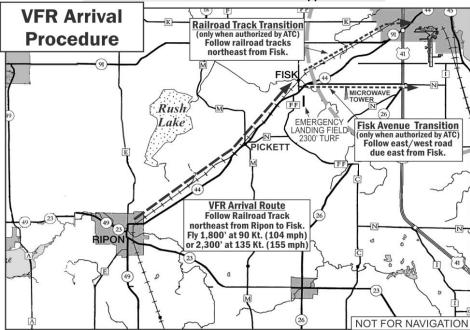
Do not "S-turn" to follow an aircraft; instead, break off the procedure; proceed to the starting point; and follow another aircraft of similar speed.

Pilots may reference Ripon and Fisk VFR Waypoints, VPRIP and VPFIS. All aircraft must visually navigate directly over the railroad tracks from Ripon to Fisk.


If possible, lower your landing gear prior to reaching Fisk.

The small town of Pickett is about 4 miles from Fisk (steam from the grain drying facility). After this point, listen very carefully for ATC instructions directed at your aircraft.

AirVenture Arrival ATIS: 125.9 Fisk Approach:120.7



Ripon



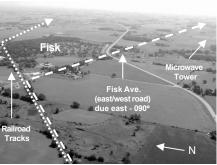
At Fisk

Controllers will call your aircraft by color and type (if known). No verbal responses are required. If you do not understand the ATC instructions, or need clarification, request instructions on frequency.

When you are in the immediate vicinity of Fisk (less than 2 miles), ATC will issue a runway assignment, transition to the airport and appropriate Tower frequency to monitor. Do not proceed beyond Fisk or change to Tower frequency without ATC authorization.

Fisk to Oshkosh

Runway assignments for the airport will include either "Follow the railroad tracks northeast" or "Reaching Fisk, turn right and follow east/west road (Fisk Ave.)".



(continued on next page)

Railroad Track Transition

Continue following the railroad tracks northeast from Fisk to Oshkosh.

Fisk Avenue Transition

Fisk Avenue runs 090° from the town of Fisk. Do not confuse this road with Highway 44.

A large microwave tower is located approximately one mile east of Fisk and ¼ mile south of Fisk Avenue. Navigate close to Fisk Ave, on the south side, but remain north of the microwave tower.

Landing Approach at Oshkosh

A waiver has been issued reducing arrival and departure separation standards for category 1 and 2 aircraft (primarily single-engine and light twinengine aircraft).

Pilots should be prepared for a combination of maneuvers that may include a short approach with descending turns, followed by touchdown at a point specified by ATC which may be almost halfway down the runway. Use extra caution to maintain a safe airspeed throughout the approach to landing.

Arrivals and Departures on Separate ATC Frequencies

Note that two separate ATC radio frequencies are used for each landing runway – departures on one frequency and arrivals on a separate frequency. As a result, landing pilots may see aircraft departing from or crossing the landing runway, but not hear ATC communications with those aircraft.

Flights of Aircraft

Some pilots travel together to AirVenture as a "flight". Flights approaching Ripon should, traffic volume permitting, advise Fisk ATC (120.7) of position, identifying as a "flight of <u>number</u> and <u>type</u> aircraft".

Flights that choose to maintain formation less than ½ mile in-trail are responsible for their own separation between members of the flight.

Although flight members generally want to remain together to the airport, this may not always be feasible. Make advance reconnection plans with all flight members in the event you become separated from one another upon arrival.

Large Formation Arrivals

To increase efficiency and safety of traffic arriving at Wittman Regional Airport, several large groups of similar-performance aircraft have been approved to make formation arrivals. Participation in these arrivals is limited to aircraft registered in each group and requires an FAA letter of authorization.

These formation arrivals are scheduled for late morning through mid-afternoon on Saturday, July 22, and for early morning on Sunday, July 23. Weather and other factors may change the schedule. Traffic using the Fisk VFR arrival to Oshkosh can expect delays during these large formation arrivals

Note - The Fisk VFR arrival will close prior to all scheduled airport closures.

Fisk Holding

Holding

ATC controllers at Fisk will advise on 120.7 when holding is necessary.

<u>Aircraft at or beyond Ripon</u>: Continue to Fisk and enter the Rush Lake holding pattern as depicted.

<u>Aircraft approaching Ripon on the</u>
<u>Green Lake Transition</u>: Watch for traffic to follow and enter the hold at Green Lake as depicted.

Aircraft approaching Green Lake on the Puckaway Lake Transition: Watch for traffic to follow and enter the hold at Puckaway Lake: Counter-clockwise starting at the SW corner.

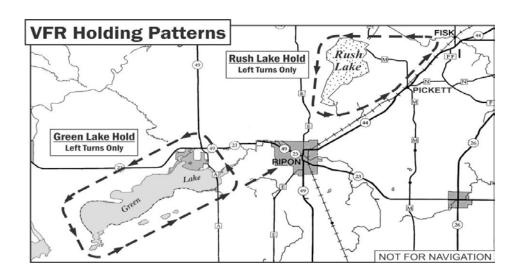
Holding pattern saturation: If the Green Lake/Puckaway Lake holding patterns are observed or reported to be nearing capacity, stay clear and proceed no further. Instead, make left turns over a point on the ground and continue to hold until ATC advises you to proceed or to transition into one of the published holding patterns.

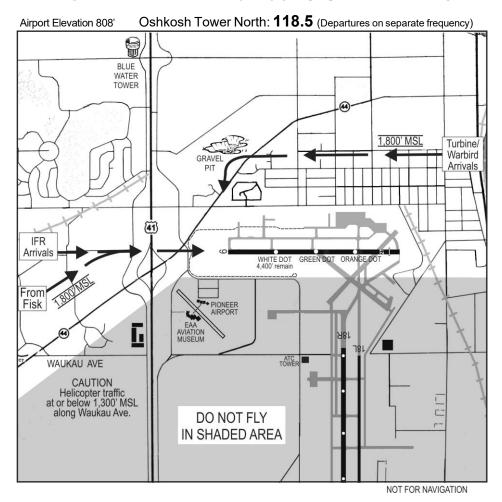
Holding Altitudes/Airspeeds: Maintain 90 knots (or maximum cruise speed if below 90 knots) and 1,800' MSL. If unable, maintain 135 knots and 2.300' MSL.

Clearing Holding Patterns

When ATC advises aircraft to depart a specific holding pattern, those aircraft shall transition to the arrival procedure in the following manner:

- Rush Lake: Rejoin railroad tracks at the southeast corner of Rush Lake and proceed northeast towards Fisk.
- <u>Green Lake</u>: Upon reaching the southeast corner of Green Lake, proceed directly to Ripon and follow the railroad tracks northeast towards Fisk.
- <u>Puckaway Lake</u>: Upon reaching the SW corner of Puckaway Lake, proceed on the transition as published toward Green Lake.
- Others: Proceed to Transition starting point and follow the procedure towards Ripon.





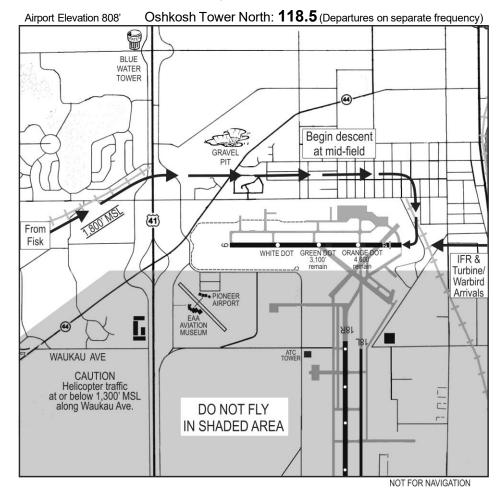
If a go-around is needed, notify ATC immediately for resequencing instructions.

RWY 9 landing distances
Threshold.......6,179'
White Dot......4.400'

After landing and when speed permits, aircraft under 6,250 lbs. are required to exit RWY 9 to the left or right, as directed, onto the sod. **Do not turn back onto the runway.** Be alert and use caution for hazards marked with cones and/or flags.

After exiting runway, you must put a parking/camping sign in windshield and follow EAA flagperson directions.

This Arrival May Require a Short Approach.



Turn base prior to reaching shoreline. **Do not** continue past shoreline **unless advised by ATC.**

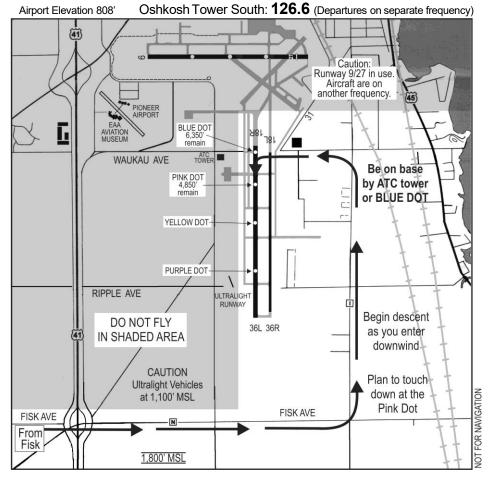
If a go-around is needed, notify ATC immediately for resequencing instructions.

After landing and when speed permits, aircraft under 6,250 lbs. are required to exit RWY 27 to the left or right, as directed, onto the sod. **Do not turn back onto the runway.** Be alert and use caution for hazards marked with cones and/or flags.

After exiting runway, you must put a parking/camping sign in windshield and follow EAA flagperson directions.

Fisk VFR Arrival to OSH RWY 18R

This Arrival Requires a Short Approach and a Long Landing.



Turn base abeam the Blue Dot. If unable, make immediate right turn to the Southeast for resequencing. **Do not** continue past the Blue Dot **unless advised by ATC.**

The RWY 18R relocated threshold is well beyond the concrete edge and is marked by Runway End Identification Lights and white lines. Do not land short of this threshold without specific Tower approval.

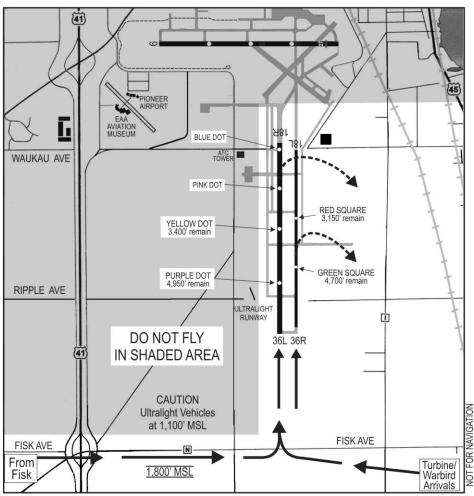
If a go-around or pattern break is needed, notify ATC immediately.

RWY 18R landing dist. Blue Dot 6,350' Pink Dot 4,850'

Fisk VFR Arrival to OSH RWYs 36L/R

Airport Elevation 808'

Oshkosh Tower South: 126.6 (Departures on separate frequency)



If a go-around is needed, notify ATC immediately and do not continue past ATC Tower. If unable to notify ATC, make a right turn to the southeast prior to ATC tower for resequencing.

Aircraft landing on RWY 36L **must not** roll beyond the Blue Dot without specific Tower authorization.

Aircraft landing on RWY 36R can expect to land long and roll to end for parking. Do not turn left unless advised by ATC. If so, you must hold short of RWY 36L until cleared via 126.6 or a pink shirt OSH controller.

Canadian Pilots

- experimental amateur-built aircraft, basic or advanced ultralight aeroplanes must obtain an FAA Special Flight Authorization (SFA) to operate in the United States.
- The SFA may be obtained from the FAA web site: www.faa.gov/aircraft/gen_av/ultralights/sfa
- The SFA must be carried on board the aircraft when operating in the UnitedStates. It constitutes valid FAA authorization to operate in United States airspace, provided • Canadian pilots flying aircraft issued a the operator of one of these specific aircraft types complies with the operating limitations that are part of the SFA.
- Canadian pilots flying Canadian registered Canadian pilots flying experimental Warbirds are encouraged to contact the FAA Milwaukee Flight Standards District Office (FSDO) to apply for an SFA for their flight to/ from Oshkosh.
 - Questions concerning this SFA should be addressed to: FAA Milwaukee FSDO. 414-486-2920; EAA Aviation Services, 920-426-4821; or Transport Canada, Recreational Aviation, 613-993-7284 or 1-800-305-2059.
 - Canadian "Flight Permit-Owner Maintenance" are prohibited from flying in the U.S.

Oshkosh No-Radio Arrival

- To enhance safety, all pilots are encouraged to use radios (including hand- held aircraft radios).
- This no-radio (NORDO) procedure is provided for use only by Vintage aircraft incapable of radio communication.
- Each arriving no-radio aircraft must land at an airport within approximately 45 minutes of Wittman Regional Airport (OSH), call Oshkosh Tower (920-424-8002) between 7 AM and 10 AM CDT and receive approval for a NORDO arrival.
- If authorized by Oshkosh Tower, no-radio aircraft will be assigned a route and runway to use based on traffic and weather conditions.
- No-radio arrivals must not taxi across RWY 18R/36L until receiving a clearance via hand signal from an FAA controller wearing a pink shirt

VFR Departure from Oshkosh

- Pilots are urged to obtain a complete weather briefing and review all applicable NOTAMs prior to departure. FSS weather briefings and flight plan filing services are available via phone at 1-800-WX-BRIEF.
- You must place a sign in your windshield with the letters "VFR" to show ground personnel that you intend to depart VFR. Note that Wittman Regional Airport is closed to departing aircraft from 8 PM until 6 AM CDT daily, during the scheduled airshows and at other times.
- Monitor the Departure ATIS(121.75)prior to engine start. There must be no engine operation or aircraft movement until the Departure ATIS indicates the airport is open.
- When the airport is IFR, all taxiing is prohibited except for aircraft with an IFR clearance.
- Taxi toward the designated runway without contacting Ground Control. Follow EAA flagperson instructions. To expedite departures, you may be directed to a different runway than you expected.

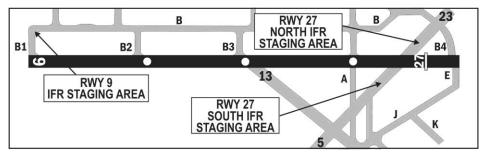
- FAA controllers wearing pink shirts are stationed on elevated platforms near the runway departure points. Monitor their radio frequency, listed on page16.
- After takeoff, fly the routes depicted on page 16, based on your departure runway.
 - -- You must avoid the Ripon/Fisk arrival route and the AirVenture Seaplane Base.
 - -- RWY 36L departures must turn <u>right</u> to heading 150° prior to ATC Tower.
- Milwaukee Approach Control will not provide VFR traffic advisories within 70 NM of Oshkosh.

A waiver has been issued reducing arrival and departure separation standards for category1 and 2 aircraft (primarily single-engine and light twin engine aircraft).

Another waiver has been issued amending "Line Up and Wait" procedures; more than one aircraft may be instructed to "Line Up and Wait" on both sides of the runway centerline.

IFR Departure from Oshkosh

- See page 28 for departure routings.
- You must place a sign in aircraft windshield with block letters "IFR" to specify routing by ground personnel.
- Monitor Departure ATIS(121.75) prior to engine start.
- Request IFR departure clearance from Clearance Delivery(119.05) no more than 20 minutes prior to your STMP reservation time (see page 26). Do not start engines until authorized by Clearance Delivery.
- Remain on 119.05 until told to contact Ground Control (132.3).
- Taxi as instructed by Ground Control and EAA flagpersons. Unless directed by Ground Control, ensure you are established in the IFR staging area for your assigned runway (see chart below)
- IFR clearances are not valid without a transponder code. Expect transponder code assignment just prior to departure.
 Do not take off without an assigned transponder code.

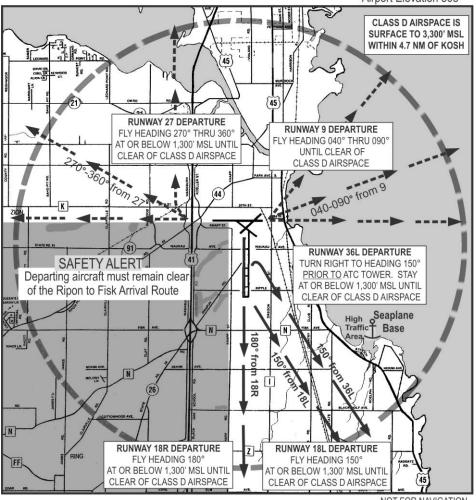


VFR Departure from Oshkosh

| Departure From | Remaining | <u>Monitor</u> |
|----------------------|-----------|----------------|
| RWY 9 at TWY B1 | 6,150' | 128.75 |
| RWY 9 at TWY B2 | 4,600' | 128.75 |
| RWY 18L | 6,300' | 126.6 |
| RWY 18R at TowerRoad | 6,300' | 118.9 |
| RWY 27 at TWY A | 4,600' | 128.75 |
| RWY 36L at TWY P5 | 5,050' | 118.9 |

| Oshkosh Departure Frequencies | | |
|-------------------------------|--------|--|
| AirVenture Departure ATIS | 121.75 | |
| Oshkosh Clearance Delivery | 119.05 | |
| Oshkosh Ground Control | 132.3 | |
| Oshkosh UHF | 290.9 | |
| Green Bay Radio | 122.25 | |
| OSH VORTAC | 116.75 | |

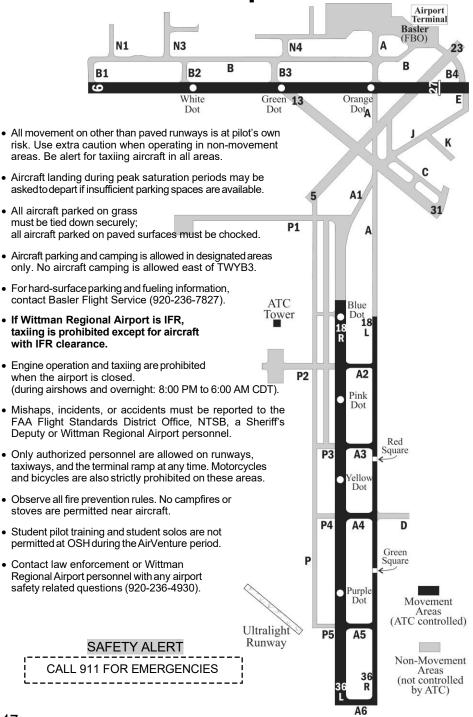
Airport Elevation 808'



NOT FOR NAVIGATION

SAFETY ALERT: Do not depart on RWYs 13/31 or 5/23; they are closed.

Oshkosh Airport Notes



Turbine/Warbird Arrival

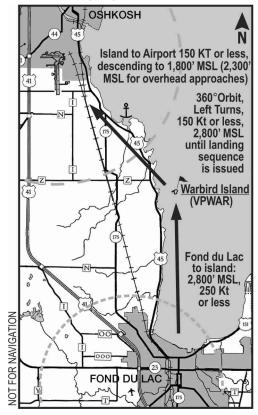
Restricted to aircraft types listed

- This procedure is restricted to highperformance turbojet, turboprop, and Warbird aircraft capable of cruising at 130 knots or greater. Slower Warbird aircraft shall use the VFR Arrival from the ATC designated Transition (pages 5-14).
- The city of Fond du Lac is the entry point for all Turbine/Warbird arrivals. Monitor the AirVenture Arrival ATIS (125.9) for anticipated landing runways (see charts on pages 10-13).
- Avoid the Fond du Lac County Airport (FLD) airspace. FLD has a temporary control tower from Saturday, July 22 until Sunday, July 30, 2023 (operating hours on page 22). FLD airspace is 3,300' MSL and below within 4 NM.
- Aircraft weighing more than 12,500 pounds must advise ATC on initial contact.
- All aircraft shall report arrival over the city of Fond du Lac and again at Warbird Island to Oshkosh Tower on the appropriate tower frequency:
 - When RWY 36L/R is in use, report on 126.6
 - Otherwise report on 118.5

Examples: "Blue and yellow Wildcat, Fond du Lac" "White Citation, Warbird Island"

- Proceed from the city of Fond du Lac direct to Warbird Island (6 miles SE of OSH, along the west shore of Lake Winnebago). When 4 NM North of FLD, descend to maintain 2,800' MSL.
- Pilots may be instructed to orbit the island until a landing sequence is issued.
 Use caution; make left turns; and stay alert for other aircraft!
- When cleared at Warbird Island, proceed to the assigned runway as directed by ATC, reduce speed to 150 knots or less and begin descent to 1,800' MSL (2,300' MSL for overhead approaches). Pilots are cautioned to maintain VFR separation at all times.

- If your landing clearance appears unsafe because of spacing, speed of preceding aircraft, or any other reason, go around!
 A new sequence will be issued.
- Pilots may request a 360° overhead approach to RWY 36 L/R or RWY 27.
 Break altitude is 2,300' MSL. Expect a right break only.
- ATC may initiate a 360° overhead approach to other runways as needed for spacing. Break altitude will be 2,300' MSL. Expect a north break for RWYs 9/27 and an east break for RWYs18/36.
- Under all circumstances, avoid the VFR arrivals area southwest of OSH.
- Pilots of Warbird aircraft are encouraged to call Warbird Ground (123.9) when arriving at the Warbird area and also before starting engines for departure.



AirVenture Seaplane Base

The EAA AirVenture Seaplane Base, 3.8 NM southeast of OSH (134°), on the west shore of Lake Winnebago, will be operational Saturday, July 22 – Sunday, July 30, 2023 (Monday-Saturday 8:00 AM-6:00 PM and Sunday 8:00 AM-5:00 PM).

VFR Arrival

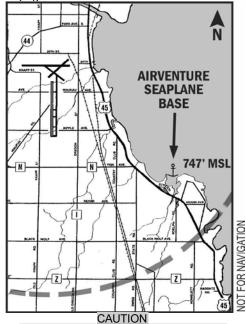
VFR flight plans should use destination identifier 96WI.

At times, Lake Winnebago can have very rough water conditions. Water condition information is available by radio call to 123.3 or by telephone at 920-230-7829. A rough water alternate landing area at Warbird Island is shown on page 18.

Seaplane arrivals should avoid nearby Class D airspace, except when on approach and departure east from the Seaplane Base over Lake Winnebago.

Do not use the Fisk VFR arrival route and do not contact Oshkosh Tower.

Fly a pattern over water, 1,350' MSL or below, with left turns. Landing and takeoff patterns are at pilot's discretion. Avoid flying low over boats and structures.



Turbine and Warbird aircraft along shoreline at or above 1,800' MSL.

| AirVenture Seaplane Base | 123.3 |
|----------------------------|--------------|
| Green Bay Radio | 122.25 |
| AirVenture Arrival ATIS | 125.9 |
| AirVenture Departure ATIS. | 121.75 |
| Seaplane Base telephone | 920-230-7829 |

Seaplane Base Notes

Information on housing, food, activities, arrival procedures, and important **rough** water alternate landing areas is available at www.eaa.org/seaplanebase, by calling 920-203-9099, or by e-mail before the event to airventureseaplanes@gmail.com.

- The Seaplane Base radio frequency is 123.3; however a radio is not required.
 Operators are authorized to deviate from the two-way radio communications requirements of FAR 91.129(c) for arriving and departing at EAA AirVenture 2023.
- Helicopter operations require prior approval via telephone(920-230-7829).
- Pilot briefings are mandatory prior to local flights or departures.
- Taxislowly in bay near lagoon; heavy traffic enters and leaves lagoon.
- No takeoff or landings allowed in lagoon.
- No takeoffs allowed directly over seaplane base shoreline or crowds. With south wind use lagoon opening as line of reference for takeoffs and turn east to stay over lagoon and farm fields when climbing.
- Boats are available to take you to and from your aircraft.
- Larger aircraft may anchor in the bay next to the lagoon.
- Daily camping with showers is available to pilots and crew operating from the base.
- Bus transportation is available to and from the main EAA AirVenture site.
- Wittman Regional Airport (OSH) is closed during airshows, so you must land outside its Airshow Demonstration Area (page 1) and then taxi to the Seaplane Base. No operations are allowed during TFRs.
- Amphibian aircraft may also land at OSH and park in a designated location in the Vintage Aircraft area. Use the Fisk VFR Arrival (pages 5-14) and windshield sign code SP as described on page 1.

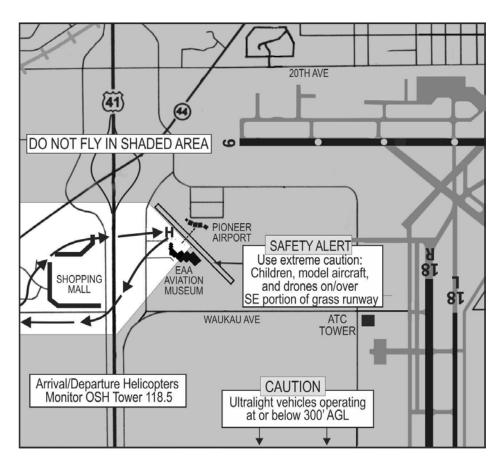
Transient Helicopter VFR Arrival/Departure Transient helicopter operations are limited

The AirVenture helipad and long-term helicopter parking are located on Pioneer Airport. The helipad is designated on a turf area with a white box surrounding the letters "HELI". Camping is not allowed in this area.

- Obtain AirVenture Arrival ATIS (125.9) prior to entering Oshkosh Class D airspace.
- Helicopters arriving VFR shall enter the Oshkosh Class D airspace from the west, following and remaining north of Waukau Ave. at 1,300' MSL. Stay south of Runway 9/27 and monitor Oshkosh Tower (118.5).
- Caution: High-volume, fixed-wing traffic along railroad tracks to Runway 9/27; Ultralight vehicles operating at or below 1.100' MSL south of Waukau Ave.: Continuous Pioneer EAA helicopter operations; Zeppelin mooring near helipad. Landing at Pioneer Airport is at pilot's discretion.

- to arrivals and departures; no local flights.
- Arrivals/departures are not authorized when Wittman Regional Airport (OSH) is IFR or closed, including during the daily airshows (times on page 1).
- · Helicopters may depart VFR from Pioneer Airport at pilot's discretion. Obtain AirVenture Departure ATIS (121.75) and then monitor Oshkosh Tower (118.5). Depart north of the AirVenture Museum and remain well south of the RWY 9/27 extended centerline. Follow and remain south of Waukau Ave at 1,300' MSL until clear of Class D airspace to the west.

Helicopter operators are authorized to deviate from the two-way radio communications requirements specified in FAR 91.129(c) for arriving and departing at EAA AirVenture 2023.



Ultralight/Homebuilt Rotorcraft Arrival/Departure

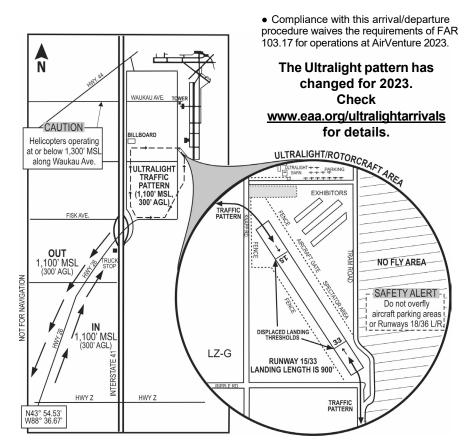
This procedure is effective Saturday, July 22, and Sunday, July 23, 2023, 7:00 AM to 8:00 PM CDT, and Monday July 24 through Sunday July 30, 2023, 7:00 AM to 2:15 PM and 6:30 PM to 8:00 PM CDT.

The procedure may be used only after receiving approval from EAA Ultralight Flightline Operations (920-230-7759).

Helicopters and gyroplanes flying in should arrive between Noon and 2:00 PM CDT unless prior arrangements have been made. Large helicopters should use the Transient Helicopter procedure (page 20) and land at Pioneer Airport.

- If radio equipped, monitor AirVenture Arrival ATIS (125.9) prior to entering at Highway Z and Highway 26. Then monitor Ultralight/Rotorcraft advisory frequency (123.75).
- Enter at Highway Z and Highway 26, approximately 5 miles SW of Oshkosh.

- Be alert for aircraft inbound from Fisk entering a left base for RWY 36L/R. Maintain a vigilant watch at all times while flying into or out of the Oshkosh a re a .
- Pattern is clockwise (right turns) for landings to the southeast. Pattern is counter-clockwise (left turns) for landings to the northwest.
- Ultralights/Rotorcraft must remain clear of OSH RWYs 18L/R and 3 6 L /R.
- Runway closure will be marked with a yellow X. Be prepared to divert to an alternate airport when runway is closed.
- Use caution for numerous obstructions near approach and departure ends of Ultralight RWYs 15 and 33.
- · Departing traffic has the right of way.
- Do not fly over people, houses, livestock, parked aircraft, etc. lower than 300' AGL.
- If radio equipped, obtain AirVenture Departure ATIS (121.75) prior to departure.



Fond du Lac Arrival/Departure

The FAA will operate a temporary air traffic control tower at the Fond du Lac County Airport (FLD) from Saturday, July 22 through Sunday, July 30, 2023. The Tower will be operational from 7:00 AM until 8:30 PM CDT, except closing at 5:00 PM CDT on Sunday, July 30.

Communication with FLD Tower is required when at or below 3,300' MSL within 4 NM of FLD. See graphic below for locations to contact Tower.

- Because of expected delays due to heavy traffic volume, watch your fuel status closely.
- To enhance safety, arrivals after sunset are discouraged.
- Be alert for high-density traffic en route to Oshkosh and for Turbine/Warbird aircraft in vicinity of FLD airport.
- Turn lights on within 30 miles of FLD.

VFR Arrival

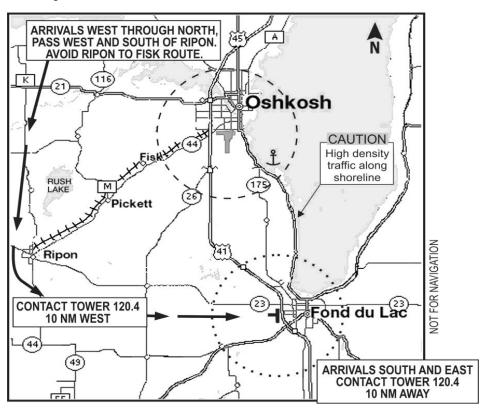
- Obtain Fond du Lac ATIS (121.1).
- Avoid high-traffic arrival routes from Ripon to Fisk and along shoreline.
- Contact Fond du Lac Tower (120.4) when 10 NM from airport.
- After landing, close VFR flight plan with Green Bay Radio (122.5).

IFR Arrival

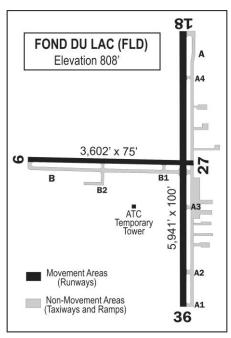
See IFR Information on pages 26-27. Expect a visual approach or radar vectors to a final approach course from Milwaukee Approach. Weather permitting, cancel IFR with Milwaukee Approach and proceed VFR to the airport.

No-radio (NORDO) Arrival

Follow another aircraft if possible and watch the Tower for a green or red light.



Fond du Lac Arrival/Departure continued



Fond du Lac Airport Notes

- All movement on other than paved runways is at pilot's own risk.
- Do not walk across taxiways or runways.
- · Camping and showers are available.
- Bring your own tie downs; all aircraft must be secured.
- Hard surface parking available by prior arrangement with Fond du Lac Skyport (920-922-6000).
- Scheduled transportation is available to/from Oshkosh.
- FBO is unattended 9:00 PM 6:30AM.

PILOT NOTICE

A waiver has been issued reducing arrival and departure standards for category 1 and 2 aircraft (primarily single engine and light twin engine aircraft).

| Fond du Lac Area Frequencies | |
|---------------------------------|--------|
| ATIS | 121.1 |
| Milwaukee Approach | 127.0 |
| Temporary Tower | 120.4 |
| Ground Control | 121.85 |
| Unicom (CTAF when tower closed) | 123.05 |
| ASOS (920-922-4444) | 134.0 |
| Green Bay Radio | |

Intersection Departures

| <u>Intersection</u> | Runway Available |
|---------------------|------------------|
| RWY 18 at A4 | 4,940' |
| RWY 18 at B | 2,940' |
| RWY 27 at B1 | 2,900' |
| RWY 36 at A2 | 5,040' |
| RWY 36 at A3 | 3,740' |
| RWY 36 at B | 3,000' |
| | |

VFR Departure

Pilots are urged to obtain a complete weather briefing and review all applicable NOTAMs prior to departure. Flight plan filing and briefing services are available from Flight Service (1-800-WX-BRIEF).

IFR Departure

See page 28 for required IFR departure routings.

Within 5 minutes of taxi, contact Ground Control (121.85) and advise that you are IFR. Clearance, taxi and departure information will be issued on Ground Control frequency.

After takeoff, FLD Tower will advise when to contact Milwaukee Approach, normally when clear of traffic.

Appleton Arrival/Departure

The Control Tower at Appleton International Airport (ATW) operates from 5:30 AM until 11:00 PM CDT daily. See graphic for recommended arrival routes.

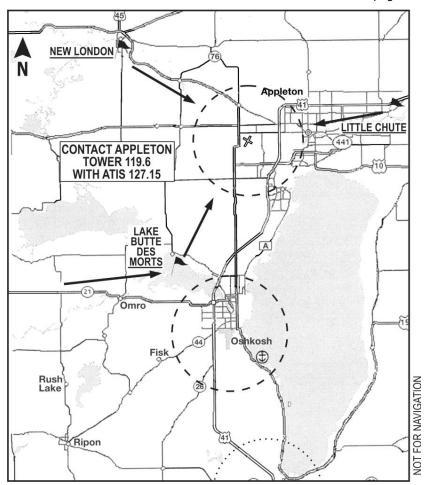
- Because of expected delays due to heavy traffic volume, watch your fuel status closely and plan an extra reserve.
- Be alert for high-density traffic en route to Oshkosh.
- Leave lights on within 30 miles of Appleton.

VFR Arrival

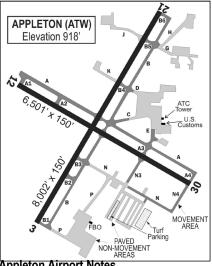
- Obtain Appleton ATIS (127.15).
- Contact Appleton Tower (119.6) over recommended VFR reporting points (New London, Little Chute, or Lake Butte Des Morts). Advise Tower of position and ATIS code received.
- After landing, cancel VFR flight plan in person at Civil Air Patrol ramp facility.
- EAA Parking on Freq 129.0

IFR Arrival

See IFR arrival information on pages 26-27.



Appleton Arrival/Departure continued



Appleton Airport Notes

- All transient parking (hard surface and grass) is in the south GA area, south of RWY 12/30 and east of RWY 3/21. Shuttles transport visitors to the FBO (Appleton Flight Center, 920-738-3034).
- · Grass and hard surface parking areas are closed to all EAA operations (arrivals and departures) from 8:00 PM until 6:00 AM CDT from Saturday, July 22, through Sunday, July 30, 2023.
- Airport management requires that all aircraft be secured to the ground. Aircraft on grass must be tied down. Tiedowns are available for purchase.
- Aircraft parking brakes must remain OFF while parked at ATW. ATW Line Staff reserve the right to move any aircraft when necessary.
- Cash and checks not accepted for services at ATW.
- Camping not allowed at Appleton (ATW).
- Scheduled transportation to and from Oshkosh is at the terminal and the FBO.
- The self-service fuel station is not available during AirVenture. Fueling is at aircraft parking and the FBO.
- International arrivals must clear Customs, located just south of the Tower. For more information, contact 920-968-2348.

| Appleton Area Frequencies |
|---|
| ATIS127.15 |
| Green Bay Approach126.3 |
| Tower (5:30 AM-11:00 PMCDT), CTAF 119.6 |
| Ground Control121.7 |
| Clearance Delivery 124.25 |
| Appleton Flight Center Unicom122.95 |
| AWOS (920-832-2597)127.15 |
| Green Bay Radio (airborne only)122.55 |
| EAA Parking129.0 |
| Land and Hold Short (LAHSO) Information(Day only) |

| Land and Hold Short (LAHSO) Information(Day only) | | |
|---|------------------|-------------------|
| Landing Runway | Hold Short Point | Measured Distance |
| RWY 03 | RWY 12/30 | 3,300 feet |
| RWY 21 | RWY 12/30 | 4,100 feet |
| RWY 30 | RWY 03/21 | 3,400 feet |

IFR Departure Routings

IFR departures must use the following routes to avoid long delays for flight plan amendment.

- Routing to KMKE and its satellite airports: KATW CHING BJB...
- Routing to KORD satellite airports: KATW CHING BJB OBK...
- Routing to KMSN and satellite airports: KATW BANKY
- Routing to other destinations below 14,000' should avoid MKE airspace:
 - Southeast: KATW NEROE WELKO...
 - South around ORD airspace: KATW BANKY DLL...(see page 27 for routing after DLL)
 - Southwest: KATW BANKY...
 - West: KATWBANKY...

VFR or IFR Departure

- Obtain ATIS (127.15).
- IFR flights: Request IFR clearance prior to engine start from Ground Control (121.7) or Clearance Delivery (124.25), as indicated on ATIS.
- Taxi to grass-parking exit, holding short of hard surface taxiways.
 - •When number one at the grass-parking exit, contact Ground Control (121.7) with position. ATIS code received, and direction of flight.
 - For VFR flight following over Lake Michigan, contact Green Bay Approach (120.2) 10 NM northwest of KMTW.

IFR Reservation Program

Special Traffic Management Program

A Special Traffic Management Program (STMP) will be implemented at the following Oshkosh Area and Madison Area airports:

Oshkosh Area Airports (use page 27 routes)

KOSH Wittman Regional
KATW Appleton International
KFLD Fond du Lac County

KSBM Sheboygan County Memorial Watertown Municipal KUNU Dodge County - Juneau 8D1 New Holstein Municipal

Madison Area Airports (no required routes)

C29 Middleton Municipal - Morey

C35 Reedsburg Municipal C47 Portage Municipal KDLL Baraboo Wisconsin Dells

KLNR Tri-County Regional – LoneRock 61C Fort Atkinson Municipal

ARRIVAL RESERVATIONS

Arrival slot reservations will be required for all nonscheduled IFR arrivals from: Thursday, July 20 1200-2000 CDT (1700-0100 UTC), Friday July 21 through Sunday, July 30, 2023 0700-2000 CDT (1200-0100 UTC).

Arrival slot reservations will be available beginning Monday, July 17 at 1200 CDT (1700 UTC) and will not be assigned more than 72 hours in advance.

Reservations will not be allocated to KOSH during the scheduled hours of the daily airshows, but they will be allocated to the other listed airports.

An IFR arrival slot reservation does not guarantee a parking spot at KOSH if parking areas are full.

DEPARTURE RESERVATIONS

Departure slot reservations will be required for all non-scheduled IFR departures from Wittman Regional Airport (KOSH), but <u>not</u> from the other listed airports. They will be required from Monday, July 24 through Sunday, July 30, 2023 0600-2000 CDT (1100-0100 UTC).

Departure slot reservations will be available beginning Friday, July 21 at 0600 CDT (1100 UTC) and will not be assigned more than 72 hours in advance or be allocated during the daily airshows.

How to Obtain a Reservation

- STMP reservation may be obtained by using the computer interface (e-STMP). A touch-tone phone interface option is no longer available.
- e-STMP: Computer access is available at <u>www.fly.faa.gov/estmp</u>. A user guide is available on the website.
- The reservation system is available 24 hours a day. If you experience difficulties with the website, contact the TFM Help Desk at (609) 485-9601.
- If you experience difficulty making / canceling / confirming a reservation, contact the Airport Reservation Office at (540) 422-4246.
- Be prepared to provide your departure / destination airports, estimated UTC time of departure / arrival, UTC date, aircraft call sign and type. Upon completion of a slot reservation, you will receive a preliminary reservation number.
- Between 24 and 12 hours prior to your arrival/departure reservation, you must confirm your reservation and you will receive a confirmation number. If your reservation is not confirmed by 12 hours prior to your reservation time, it will be cancelled and automatically returned to the reservations system for reassignment. Reservations made within 24 hours of the arrival/departure time are automatically confirmed with a confirmation number.
- The slot reservation <u>confirmation</u> number must be included in the remarks section of your flight plan.
 If possible, file flight plan at least six hours prior to departure.
- Aircraft are required to arrive at a reservation airport or depart KOSH within+/-15 minutes of their reservation time. If a reservation requires change or cancellation, please do so as early as possible, to release the slot for another flight.
- Slot reservations do not preclude possible delays if weather conditions necessitate additional traffic management initiatives.

IFR Arrival RoutePlanning

An IFR slot reservation confirmation number is required for IFR flights to the Oshkosh Area and Madison Area STMP airports listed on page 26. Keep this number on board for verification by ATC.

If you do not have a confirmed reservation number, do not file IFR to one of the STMP airports – file to a destination airport away from the Oshkosh area; then cancel IFR as appropriate and proceed to the Oshkosh area using the published VFR routes.

- File flight plans early (minimum 6 hours prior to departure, maximum 22 hours).
- Pilots departing from airports within 600 NM of KOSH should receive their IFR clearances before departure; to prevent excessive airborne holding, airborne IFR clearance pickup is not recommended.
- Canceling IFR: When the KOSH ceiling is reported at or above 4,500' and the visibility is greater than 5 miles, all IFR arrivals except turbojet and air carrier aircraft are -

strongly encouraged to cancel their IFR flight plan 60 NM from Oshkosh. Piston aircraft must then execute the VFR arrival procedure from the ATC designated Transition (pages 5-9); high-performance aircraft unable to use that procedure must use the Turbine/ Warbird arrival from Fond du Lac (page 18).

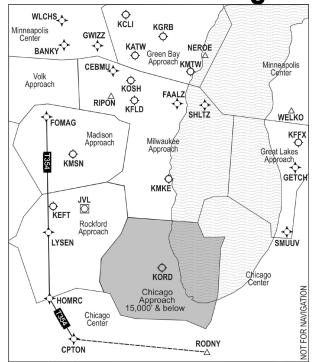
- When the reported weather is less than 4,500' ceiling or 5 miles visibility, you may retain your IFR flight plan and expect radar vectors to the active instrument runway. KOSH arrivals can expect Direct IGVEW or PRIMO for the RNAV (GPS) RWY 27 approach, or Direct WUVMO or HETUP for the RNAV (GPS) RWY 9 approach.
- Be extremely alert for a high volume of traffic with widely varying performance characteristics in the Oshkosh area.
- In VFR weather conditions, IFR arrivals at Oshkosh will be sequenced with VFR arrivals and may be asked to land on a runway dot. Review pages 10-13.

IFR Routings to Oshkosh Area airports (listed on page 26)

| | (non-RNAV aircraft can expect radar vectors) | | | | |
|--------|--|--------------------|---|---|-----------|
| FROM | | DESTINATION | ROUTE | (Shaded routes are overwater | .) |
| Northe | east: | KRYV, KUNU, or 8D | 1WELKO NERO | DE Direct or MBL NEROE Direct B KATW or WELKO NEROE GRB R | (ATW |
| East: | | | I, 1GETCH GAYL GETCH GRB [| | |
| South | | KFLD, KSBM, or 8D1 | | S T325 LUNGS RANDO V341 OSH Di S T325 HOMNY Direct | rect |
| South: | | KFLD, KSBM, or 81 | D1PNTAC SMA | RS T325 LUNGS RANDO V341 OS RS T325 HOMNY Direct RS T325 LUNGS Direct | SH Direct |
| South | west: | , , , | TW DBQ V341 O 1 DBQ V341 M DBQ V341 M | SN HOMNY Direct | |
| West: | | KFLD, KSBM, or 8D | 1BOOTY HOM | ANDO V341 OSH Direct NY Direct or ZZIPR MSN HOMNY E RANDO Direct or ZZIPR MSN Direc | |
| | | KATW | 1 WLCHS RIPO BIPID KATW | N Direct | |
| North: | | All area airports | GRB Direct | | |

IFR Departure Route Planning

- IFR flight plans should be filed prior to departure. Chicago Center, Minneapolis Center and surrounding Approach Control facilities will not accept airborne filing of flight plans within150 NM of OSH. See page 29for airborne clearance pick-up.
- Non-transponder and inoperative transponder IFR aircraft may experience lengthy delays and will only be handled as workload permits.
- Aircraft operating at or below 15,000' MSL shall not file flight plans through Chicago Approach Control airspace.
- Oshkosh departures: See IFR Reservation Program (page 26), procedures on page 15, and use routings in chart below.
- Appleton (KATW) departures:
 Use routings on page 25.
- Other area airport departures: Use routings in chart below.



IFR Routings for departures from Oshkosh area airports

| 11 1 | Crodulings to | i uepaituie | s itotti Ostikosti area aliports |
|---------------------------|------------------------|------------------|---|
| DIRECTION | ALTITUDE | TYPE | REQUIRED INITIAL ROUTES |
| All | 16,000' & above | | Radar Vectors oncourse |
| except SBM | l departures depart | ing Northeast th | nru Southeast: |
| • | 16,000' & above | RNAV | SHLTZWELKO |
| | | Non-RNAV | Radar Vectors WELKO |
| North | 15,000' & below | All | Radar Vectors on course |
| Northeast thru Southea | 15,000' & below ast | All | FOMAG T354 CPTON RODNY or <i>Radar Vectors</i> SHLTZ WELKO |
| South | 15,000' & below | All | FOMAG T354 CPTON |
| Southwest | 15,000' & below | All | FOMAG |
| West | 15,000' & below | All | BOOTY |
| Northwest | 15,000' & below | RNAV | CEBMU GWIZZ |
| | | Non-RNAV | Radar Vectors EAU |

Note: Shaded routes are over water.

Airborne IFR Clearance Pickup after VFR Departure

Aircraft departing VFR from Oshkosh area airports must use the following procedures in order to pick up IFR clearances when airborne. Note that Milwaukee Approach Control will not issue airborne IFR clearances within 100 NM of OSH.

Airborne pickup of IFR clearances may be received from the ATC facilities listed below. Flight plans <u>must specify the appropriate pickup point</u> within the facility's airspace; otherwise the facility will not be able to access your flight plan and may not issue an IFR clearance.

Madison Approach Control / Chicago Center

File Dells Regional Airport **(KDLL)** as your departure airport. Your filed route must avoid Chicago Approach Control airspace (see page 28 airspace diagram) with initial routing from table below

When over KDLL request IFR clearance based on your current altitude as follows:

- at or below 5,000', contact Madison Approach Control (135.45),
- from 5,500' through 10,000', contact Madison Approach Control (127.95),
- at or above 10,500', contact Chicago Center (133.3).

| | -,, | 3 - () |
|-----------|-----------------|-----------------------------|
| DIRECTION | FILED ALTITUDE | REQUIRED INITIAL ROUTE |
| East | 15,000' & below | KDLL FOMAG T354 CPTON RODNY |
| South | 15,000' & below | KDLL FOMAG T354 CPTON |

Rockford Approach Control

File Monroe Municipal Airport (**KEFT**) as your departure airport. Your filed route must avoid Chicago Approach Control airspace (see page 28 airspace diagram) with initial routing from table below.

Request IFR clearance from Rockford Approach Control (126.0) when west of Janesville VOR (JVL) at or below 11,500'.

| DIRECTION | FILED ALTITUDE | REQUIRED INITIAL ROUTE |
|-----------|-----------------|-----------------------------|
| East | 15,000' & below | KEFT LYSEN T354 CPTON RODNY |
| South | 15,000' & below | KEFT LYSEN T354 CPTON |

Great Lakes Approach Control (AZO)/Minneapolis Center (ZMP)/Chicago Center (ZAU)

If route of flight is WELKO or North, file from WELKO. If route of flight is South of WELKO file from Fremont, MI (**KFFX**). When halfway across Lake Michigan (Eastbound) request an IFR clearance based on your current position and altitude (see page 28 airspace diagram):

If North of WELKO, contact Minneapolis Center (120.85)

If South of WELKO

- At or Below 10,000', contact Great Lakes Approach (119.8)
- At or Above 10,500', contact Chicago Center (125.1)

Green Bay Approach Control

File Clintonville Municipal Airport (KCLI) as your departure airport. Filed route cannot re-enter Milwaukee Approach airspace (see page 28 airspace diagram). Use initial routing from table below.

Request IFR clearance from Green Bay Approach Control (126.3) when in vicinity of KCLI at or below 12,500'. Eastbound departures filed off KCLI **MUST** request IFR clearances **at least 15NM west** of Green Bay Airport (KGRB) to guarantee issuance.

| DIRECTION | FILED ALTITUDE | REQUIRED INITIAL ROUTE * |
|-----------|-------------------------------------|---|
| Southeast | 13,000' & below 14,000' & higher | KCLI NEROE GETCH (or north of that route) KCLI GRB GETCH (or north of that route) |
| West | All | KCLI BANKY |

^{*} Non-RNAV aircraft can expect radar vectors.

Flight Service Information

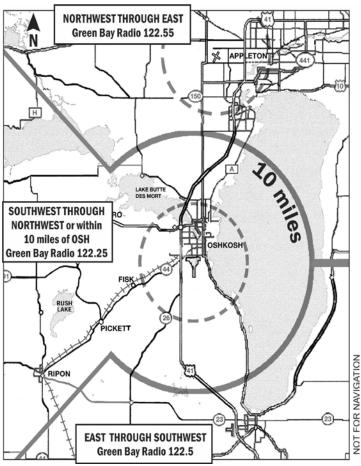
Preflight Planning and Flight Plan Filing

- Please file all flight plans as far in advance as possible. IFR flight plans can be filed up to 22 hours in advance. VFR flight plans have no advance time limit.
- Telephone briefings and flight plan filing are available 24 hours/day at 1-800-WX-BRIEF (1-800-992-7433).
- In-flight services include flight plan activation, cancellation and weather updates. See chart below for frequency.

Helpful Hints

- Inbound flights Add 30 minutes to your ETE.
- Flight plans containing multiple stops are strongly discouraged. They should be filed as separate flight plans.
- Please cancel VFR flight plans while approaching destination airport. Parking delays can exceed 45minutes.
- Air Traffic Control Towers do not forward VFR arrival information to Flight Service.
- When contacting Flight Service, provide your complete call sign, general location, and the frequency you are using.

Example: Green Bay Radio, N5241A over Ripon, 122.25



- Due to frequency congestion, air filing of flight plans is discouraged between 0600-2100 CDT.
- Avoid using 122.25 and 122.5 for weather information.
 For weather information contact Green Bay Radio near:

Green Bay: 122.55, Milwaukee: 122.4, Madison: 122.6, Wausau: 122.4.

Oshkosh Arrival Frequencies AirVenture Arrival ATIS 125.9 Fisk Approach 120.7 Oshkosh Tower North, RWY 09/27 118.5 Oshkosh Tower South, RWY 18/36 126.6 Unicom (Basler Flight Service FBO)......122.95 Green Bay Radio.....122.25 OSH VORTAC.....116.75 Oshkosh Departure Frequencies AirVenture Departure ATIS 121.75 Oshkosh Clearance Delivery 119.05 Oshkosh Ground Control......132.3 RWY 09/27 Departures Monitor 128.75 RWY 18/36 Departures Monitor...... 118.9 Milwaukee Approach 127.0 Green Bay Radio 122.25 AirVenture Seaplane Base 123.3

| Oshkosh Telephone Numbers | | | |
|--|---------------|--|--|
| AirVenture Arrival ATIS | 866-493-5553 | | |
| Oshkosh Tower for No-Radio Arrival Instructions | .920-424-8002 | | |
| Police/Fire/Medical at Oshkosh Emergencies Non-Emergencies Wittman Regional Airport | 920-236-7300 | | |

AirVenture Warbird Area.....123.9

2023 Oshkosh Airshow/TFR Times (CDT)

Monday, July 24, thru Saturday, July 29: 2:15-6:30 PM Wednesday, July 26: 8:00-10:00PM Saturday, July 29: 8:00-10:00PM Sunday, July 30: 1:00- 4:30PM

| Appleton Area Frequencies | | | |
|--|--|--|--|
| ATIS 127.15 | | | |
| Green Bay Approach 126.3 | | | |
| Tower (5:30 am-11:00pmCDT), CTAF 119.6 | | | |
| Ground Control 121.7 | | | |
| Clearance Delivery 124.25 | | | |
| Unicom 122.95 | | | |
| AWOS (920-832-2597) 127.15 | | | |
| Green Bay Radio (airborne only) 122.55 | | | |
| EAA Parking129.0 | | | |

| Fond du Lac Area Frequencies | | | |
|---------------------------------------|--|--|--|
| ATIS 121.1 | | | |
| Temporary Tower120.4 | | | |
| Ground Control121.85 | | | |
| Unicom (CTAF when tower closed)123.05 | | | |
| ASOS (920-922-4444) 134.0 | | | |
| Green Bay Radio122.55 | | | |

Clearance Delivery 414-489-2174

Sheboygan Telephone Numbers

From Noon CDT July 20 through 6:00 AM CDT July 31, 2023, Wittman Regional Airport will be closed to all ARRIVING aircraft from 8:00 PM until 7:00 AM CDT daily and closed to all DEPARTING aircraft from 8:00 PM until 6:00 AM CDT daily.

The airport will also close periodically for aerobatic demonstrations, TFRs, or other special activities.

During airport closure periods, no arrivals, departures, engine operation or aircraft movement is permitted.

For a free, printed copy of this Notice booklet, call EAA at 1-800-564-6322.

To view or download this information, visit www.eaa.org/notam, or www.faa.gov/air traffic/publications/notices.

FUTURE AIRVENTURE DATES
July 22 - July 28,2024
July 21 - July 27, 2025